# **Crystal Lakes Fuel Mitigation Grant 2001**

Colorado State Forest Service Fort Collins District Foothills Campus Bldg 1052 Colorado State University Fort Collins, CO 80523-5075

#### **Subdivision Stats**

6400 acres
1710 lots
7500-9500 foot elevation
Pilot/ Demonstration project
treatment of commonly owned and private lands

## **Grant Proposal**

Inventory and Plan
Stand Preparation
Harvest Plan/Product Marketing
Sale Administration
Slash Disposal

### **Targets**

Inventory 108 acres
Treat 30
Grant \$ 5,000.00
Match \$ 9440.00
Total Cost \$14440.00

#### Comments

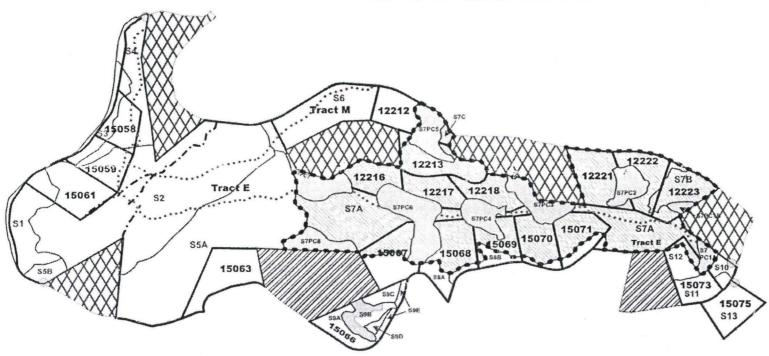
Stagnant stand, BA 240+ avg., multi-story
Mostly LPP, limber pine, subalpine fir, ponderosa pine
Dwarf Mistletoe, Rot
Previous mitigation projects
Ongoing slash disposal program
Previous wildfires

1980 Bear Trap 2734 acres
1996 fires-45 acres, 10 acres
1880 fire

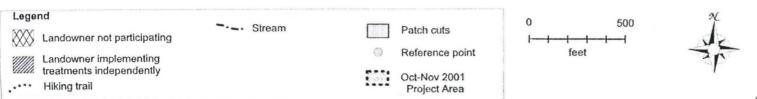
25 of 32 Property owners participated Patch cuts on multiple ownerships


#### **Partners**

Crystal Lakes HOA, and Volunteer Fire Department Advanced Forestry, forestry consultant Black Dog Forestry, timber harvest CSFS CRYSTAL LAKES ROAD AND RECREATION ASSOCIATION / GREENBELT COMMITTEE FOREST MANGEMENT DEMONSTRATION PROJECT - FILING 15/12
PROJECT AREA MAP OCTOBER - NOVEMBER 2001




Lots included in the project are labeled in bold type.





Crystal Lakes Patch Cut Bear Trap Burn in background (2734 acres in 1980)



Crystal Lakes Patch Cut Community open space and private lot