The Colorado Rare Plant Technical Committee presents:

4th Annual

Rare Plant Symposium



Sponsored by:

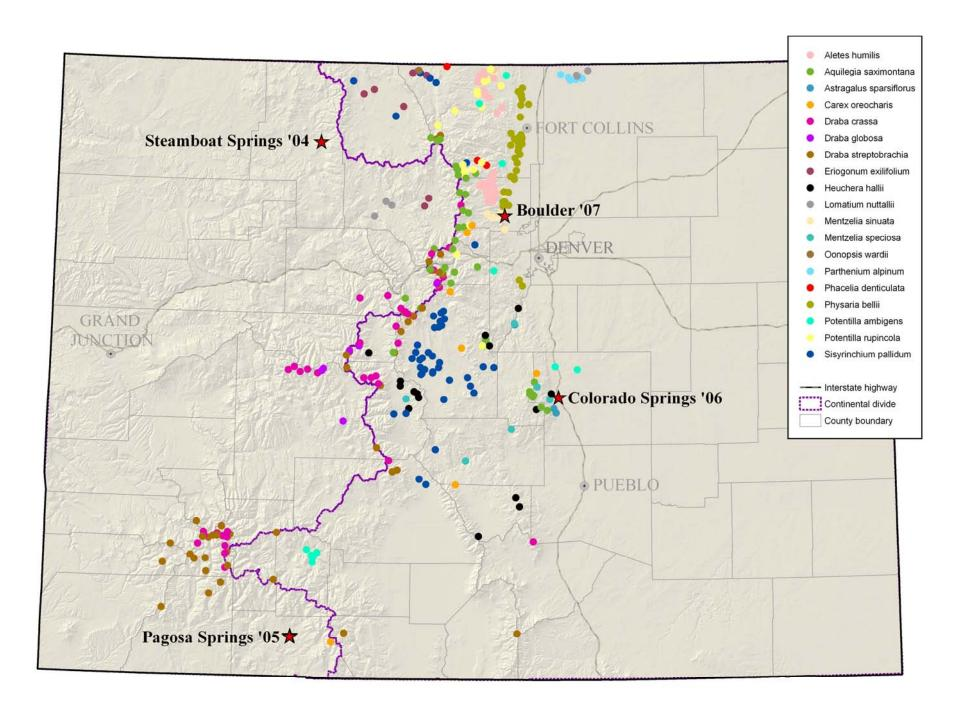
Colorado Native Plant Society
University of Colorado Herbarium
US Fish and Wildlife Service
Colorado Natural Heritage Program
USDA Forest Service











Aletes humilis Larimer Aletes

Federal status: None

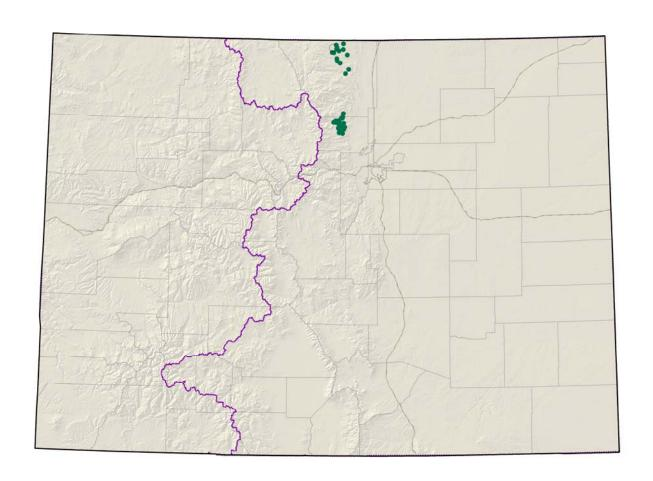
Heritage ranks: G2G3/S2S3

Global distribution:

Colorado (Larimer and Boulder counties). Possibly extending into southern Wyoming.



Aletes humilis



Last observed in Colorado: June 2007

Colorado occurrences: 36, 1 historical

Colorado individuals: 15,000+

Primary threats: Recreational uses are the primary threat.

Land ownership/management: Private 67%, TNC 33%

Aletes nuttallii = Lomatium nutallii

Nuttall's Desert-parsley

Federal status: None

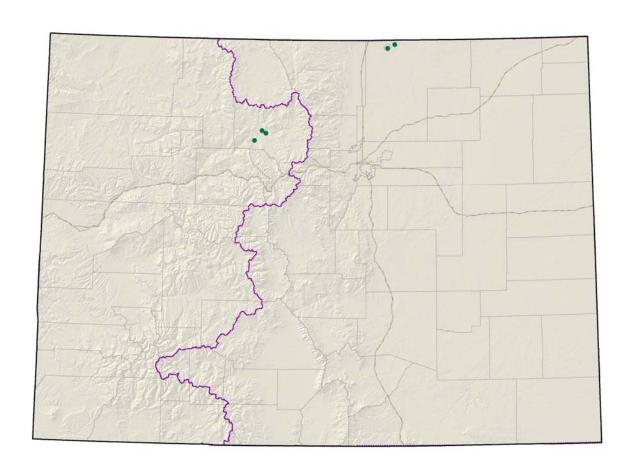
Heritage ranks: G3/S1

Global distribution:

Montana, Wyoming, Nebraska, South Dakota (historical), Colorado (Grand and Weld counties).



Aletes nuttallii



Last observed in Colorado: June 2005

Colorado occurrences: 6, 1 historical

Colorado individuals: 6,500

Primary threats: ORV use, weeds, cattle trampling

Land ownership/management: State 50%, Private 50%

Aquilegia saximontana Rocky Mountain Columbine

Federal status: None

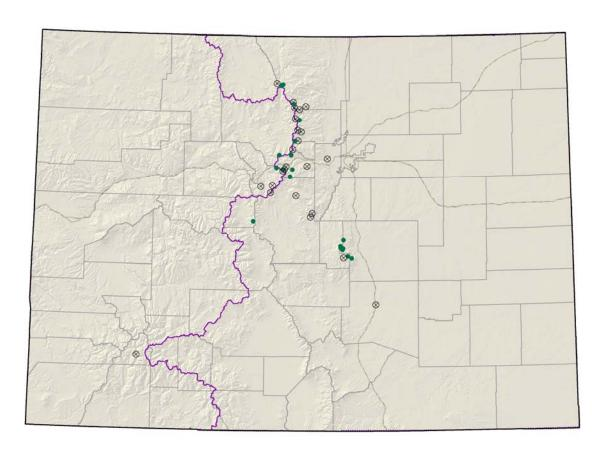
Heritage ranks: G3/S3

Global distribution:

Colorado (Boulder, Clear Creek, El Paso, Gilpin, Jackson, Lake, Larimer, Park, Pueblo, San Juan, Summit, and Teller counties).



Aquilegia saximontana



Last observed in Colorado: July 2007

Colorado occurrences: 46, 23 historical

Colorado individuals: 1,500

Primary threats: recreational uses, road work pika grazing,

rock garden collecting

Land ownership/management: USFS 70%, NPS 15%, Private 12%,

State 4%

Astragalus sparsiflorus Front Range Milk-vetch

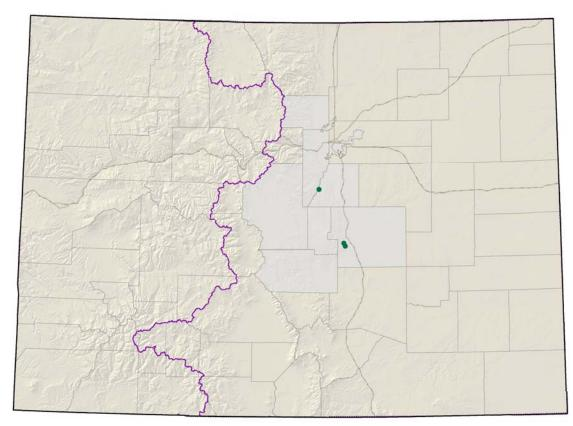
Federal status: None

Heritage ranks: G3?/S3?

Global distribution:

Colorado endemic (Douglas, Denver, El Paso, Park, Fremont, Teller, Boulder, and Jefferson counties).

Astragalus sparsiflorus



Last observed in Colorado: July 2005

Colorado occurrences: 3

Colorado individuals: unknown

Primary threats: unknown

Land ownership/management: Private 100%

Bolophyta alpina = Parthenium alpinum Alpine Fever-few

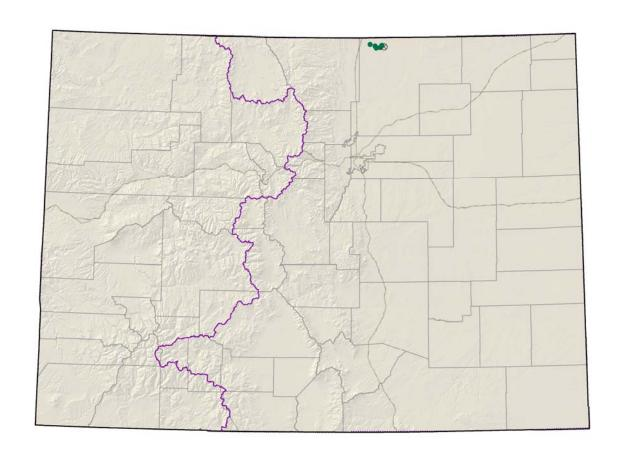
Federal status: None

Heritage ranks: G3/S1

Global distribution:
Wyoming, New Mexico,
Colorado (Weld County)



Bolophyta alpina



Last observed in Colorado: June 2007

Colorado occurrences: 1 large metapopulation (numerous

subpopulations 1 historical

Colorado individuals: 100,000+

Primary threats: Incidental grazing, hay dumping (State),

pipelines

Land ownership/management: State, Private

Carex oreocharis Grassy Slope Sedge

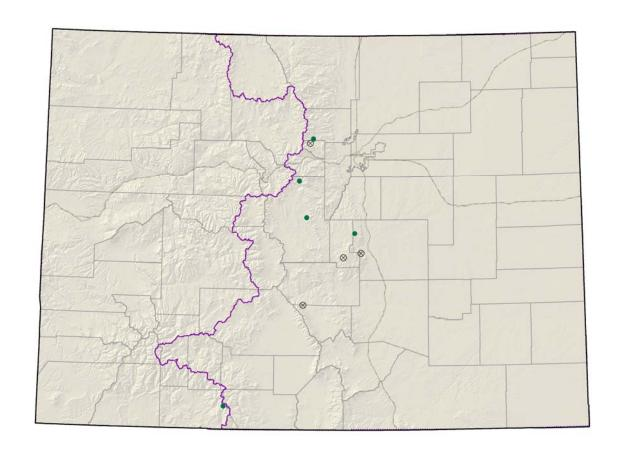
Federal status: None

Heritage ranks: G3/S1

Global distribution:

Arizona, New Mexico, Wyoming, Colorado (Boulder, Conejos, Custer, El Paso, Gilpin, Park, and Teller counties).

Carex oreocharis



Last observed in Colorado: August 2000

Colorado occurrences: 9, 4 historical

Colorado individuals: several thousand

Primary threats: weeds, road construction, grazing

Land ownership/management: USFS 80%, Private 20%

Draba crassa Thick-leaf Whitlow-grass

Federal status: None

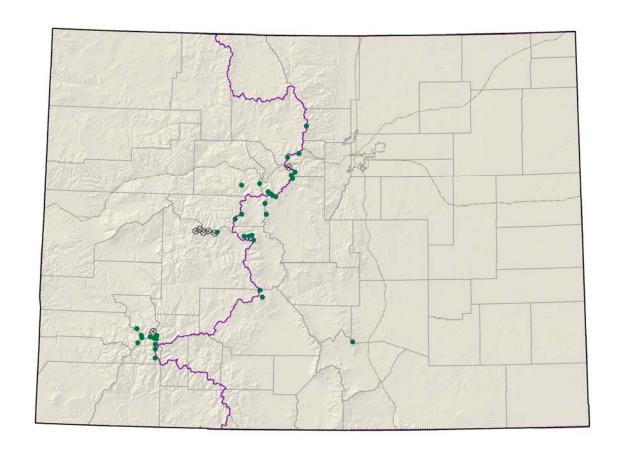
Heritage ranks: G3/S3

Global distribution:

Montana, Wyoming, Utah, Colorado (Chaffee, Clear Creek, Eagle, Grand, Gunnison, Huerfano, Lake, Ouray, Park, Pitkin, Pueblo, Saguache, San Juan, San Miguel, Summit counties).



Draba crassa



Last observed in Colorado: August 2007

Colorado occurrences: 42, 8 historical

Colorado individuals: 2,700 +

Primary threats: recreational uses

Land ownership/management: USFS 85%, Private 15%

Draba globosa Rockcress Draba

Federal status: None

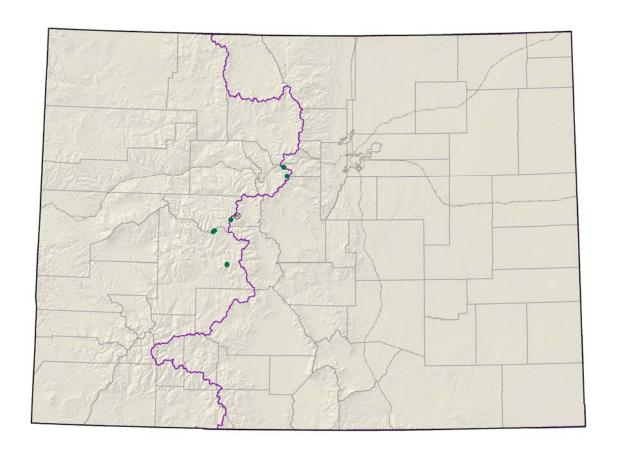
Heritage ranks: G3/S1

Global distribution:

Idaho, Montana, Utah, Wyoming, Colorado (Clear Creek, Gunnison, Lake, and Pitkin counties).



Draba globosa



Last observed in Colorado: August 2006

Colorado occurrences: 7, 1 historical

Colorado individuals: 150

Primary threats: recreational use, potential mining

Land ownership/management: USFS

Draba streptobrachia Colorado Divide Whitlow-grass

Federal status: None

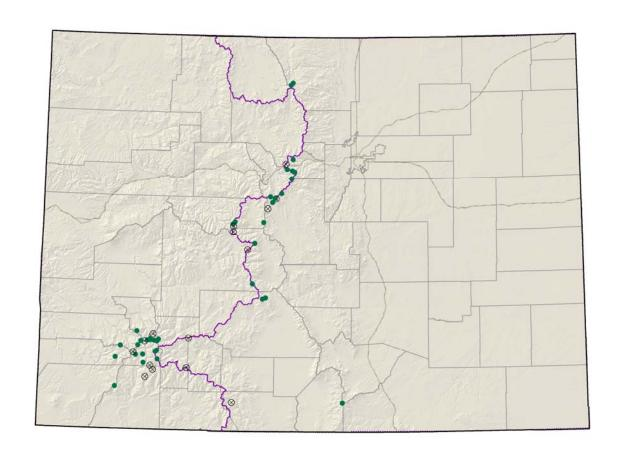
Heritage ranks: G3/S3

Global distribution:

Colorado endemic (Chaffee, Clear Creek, Conejos, Costilla, Dolores, Gunnison, Hinsdale, Huerfano, La Plata, Lake, Larimer, Mineral, Ouray, Park, Pitkin, Saguache, San Juan, San Miguel, and Summit counties).



Draba streptobrachia



Last observed in Colorado: August 2006

Colorado occurrences: 52, 15 historical

Colorado individuals: unknown

Primary threats: recreation

Land ownership/management: USFS 63%, BLM 19%, Private 19%

Eriogonum exilifolium Dropleaf Wild Buckwheat

Federal status: USFS sensitive

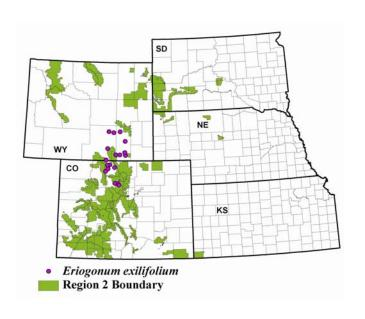
Heritage ranks: G3/S2

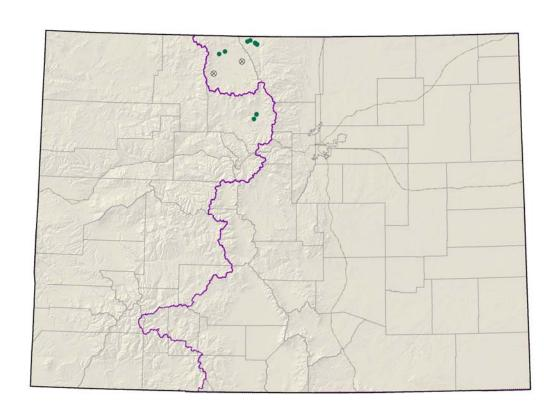
Global distribution:

Wyoming, Colorado (Grand, Jackson, and Larimer counties).



Eriogonum exilifolium





Last observed in Colorado:

Colorado occurrences:

Colorado individuals:

Primary threats:

Land ownership/management:

September 2005

10, 2 historical

greater that 1,000,000

weeds, incompatible grazing, roads

BLM 100%


Heuchera hallii Front Range Alum-root

Federal status: None

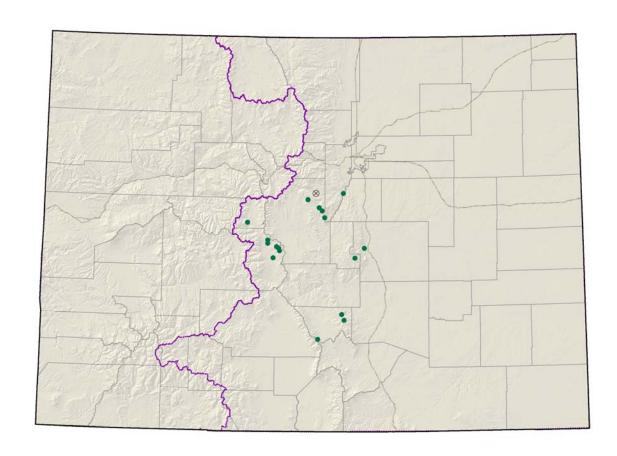
Heritage ranks: G3/S3

Global distribution:

Colorado endemic (Chaffee, Custer, Douglas, El Paso, Jefferson, Lake, Park, and Teller counties).



Heuchera hallii



Last observed in Colorado: June 2002

Colorado occurrences: 18, 1 historical

Colorado individuals: unknown, locally common

Primary threats: unknown

Land ownership/management: USFS 100%

Nuttallia (Mentzelia) sinuata Wavy-leaf Stickleaf

Federal status: None

Heritage ranks: G3/S2

Global distribution:
Wyoming and Colorado
(Boulder and Larimer counties).



Nuttallia sinuata



Last observed in Colorado: 2006

Colorado occurrences: 8+

Colorado individuals: hundreds+

Primary threats: road work, misidentification as weeds

Land ownership/management: USFS 67%, City 33%

Nuttallia speciosa Jeweled Blazingstar

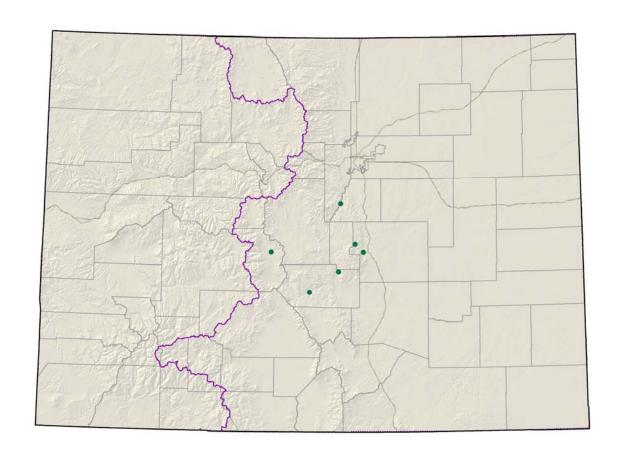
Federal status: None

Heritage ranks: G3?/S3?

Global distribution:

Wyoming and Colorado
(Arapahoe, Chaffee, Clear
Creek, Douglas, El Paso,
Fremont, Gilpin, Jefferson,
Mineral, Sauguache, and Teller
counties).

Nuttallia speciosa



Last observed in Colorado: June 2006

Colorado occurrences: 6+

Colorado individuals: unknown

Primary threats: road work, recreation, weeds

Land ownership/management: BLM 100%

Oönopsis wardii Ward's Golden-weed

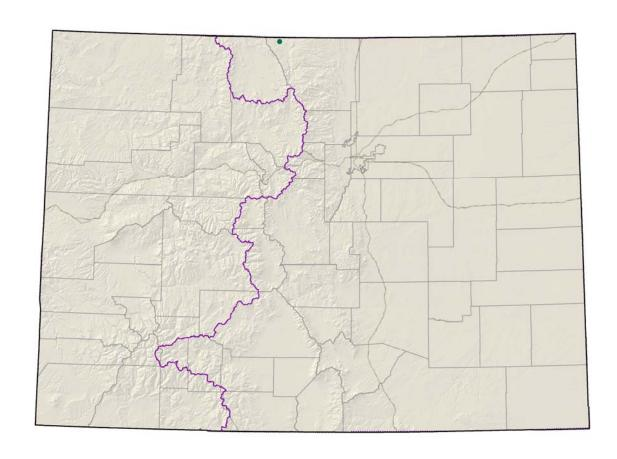
Federal status: None

Heritage ranks: G3/S1

Global distribution:
Wyoming and Colorado
(Larimer County).



Oönopsis wardii



Last observed in Colorado: August 2004

Colorado occurrences:

Colorado individuals: 300+

Primary threats: incompatible grazing

Land ownership/management: BLM

Phacelia denticulata Rocky Mountain Phacelia

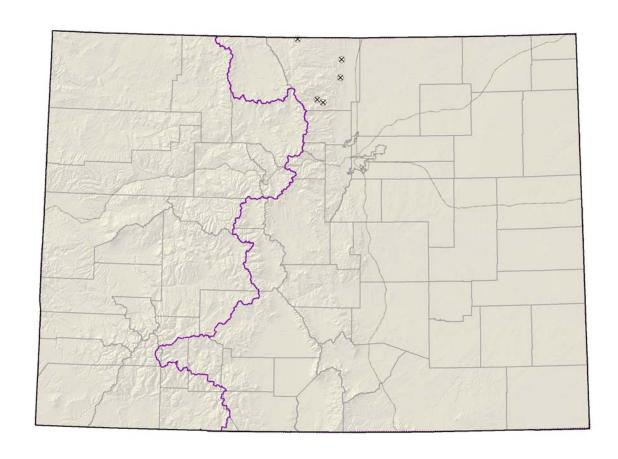
Federal status: None

Heritage ranks: G3?/S3?

Global distribution:

Wyoming, New Mexico, Colorado (Boulder, Clear Creek, Douglas, El Paso, Larimer, Las Animas, and Park counties).

Phacelia denticulata



Last observed in Colorado: 1985

Colorado occurrences: 5+; all historical

Colorado individuals: unknown

Primary threats: unknown

Land ownership/management: unknown


Physaria bellii Bell's Twinpod

Federal status: None

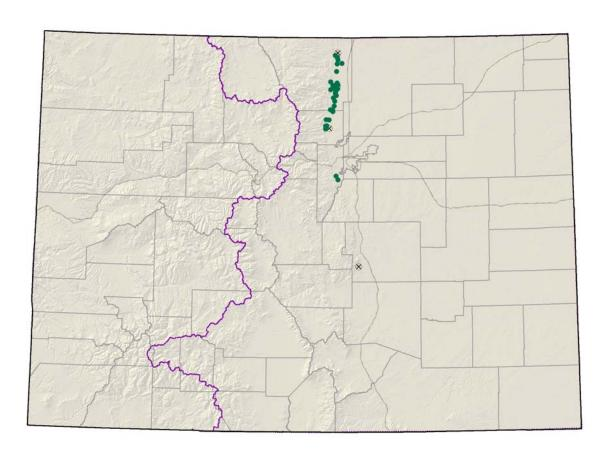
Heritage ranks: G2G3/S2S3

Global distribution:

Colorado endemic (Boulder, Jefferson, and Larimer counties). One historical record from El Paso County.



Physaria bellii



Last observed in Colorado: A

Colorado occurrences:

Colorado individuals:

Primary threats:

August 2006

36, 4 historical

Approximately 1 million

Residential development, limestone

mining, and road work, weeds

Land ownership/management: Private 67%, Local government 33%


Potentilla ambigens Southern Rocky Mountain Cinquefoil

Federal status: None

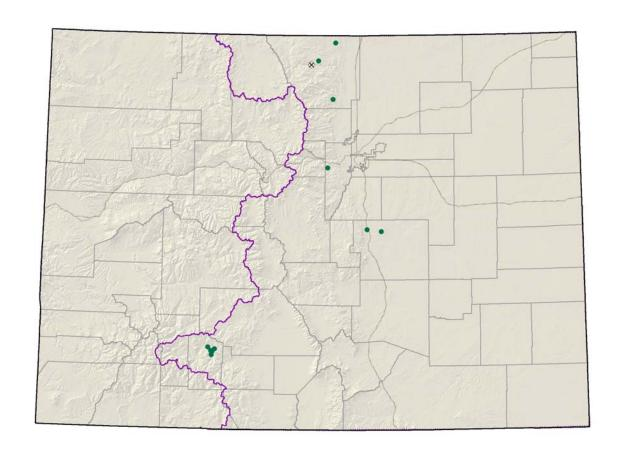
Heritage ranks: G3/S1S2

Global distribution:

New Mexico, Wyoming (historical), and Colorado (El Paso, Jefferson, Larimer and Mineral counties).



Potentilla ambigens



Last observed in Colorado: September 2004

Colorado occurrences: 13, 1 historical

Colorado individuals: 5,000

Primary threats: recreation, grazing, weeds

Land ownership/management: USFS, DoD, local government, state,

private

Potentilla rupincola Rocky Mountain Cinquefoil

Federal status: USFS Sensitive


Heritage ranks: G2/S2

Global distribution:

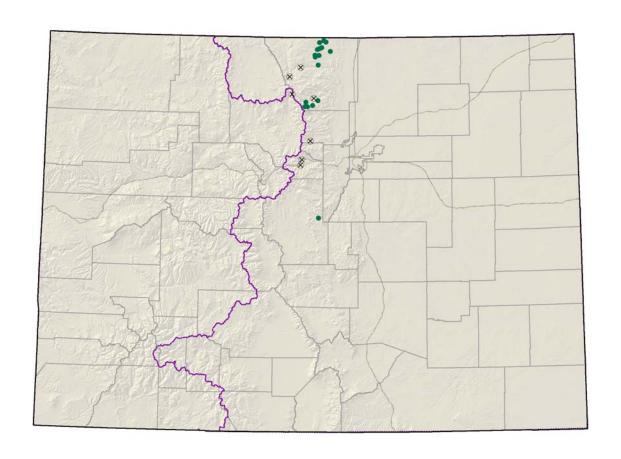
Colorado endemic.

Larimer and Park counties.

Historically from Boulder and
Gilpin counties.



Potentilla rupincola



Last observed in Colorado: August 2004

Colorado occurrences: 24, 7 historical

Colorado individuals: 36,000+

Primary threats: weeds, residential and commercial

development, road work, recreation.

Land ownership/management: Private 67%, USFS 17%, State 17%

Sisyrinchium pallidum Pale Blue-eye-grass

Federal status: BLM Sensitive

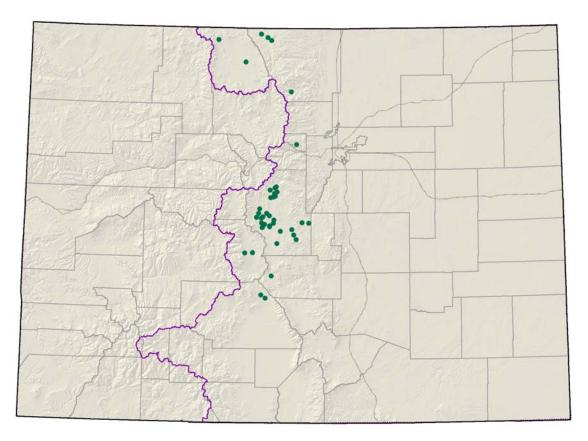
Heritage ranks: G2G3/S2

Global distribution:

Wyoming and Colorado (Chaffee, Gilpin, Fremont, Jackson, Larimer, Park, and Saguache counties).



Sisyrinchium pallidum



Last observed in Colorado: July 2006

Colorado occurrences: 43

Colorado individuals: 11,000

Primary threats: road work, residential development, grazing,

peat mining, and recreational activities.

Land ownership/management: Private 54%, BLM 23%, State 15%, NGO 8%